

LO	T ALLOWABLE	ROA CHARL	
			Max
LOT#	Allowable		Allowable
	BUA	Reserve BUA	Allowable BUA (s.f.) 602,250 93,600 93,600 695,850 prior to  JMMARY 87,375 30,680 76,700 16,350 9,825 220,930 provided prio ARY 3,056,997 695,850 220,930 916,780 29.99% ARY 533,610 267,023 434,293 335,412 125,453
50' x 130' (146)	55%		602,250
20' x 112' (60)	65%		93,600
Max Total BUA (sf)			695,850
Note: A <b>BUA</b> As-b	ouilt lot survey sl	nall be provided p	orior to
issuance of C.O. for	each lot		
RIGHT-OF-WA	Y (ROW) ALLO	WABLE BUA S	UMMARY
Roads (sf)			87,375
Curb & Gutter (sf)			30,680
Sidewalk (sf)			76,700
Dr/way Aprons (sf)			16,350
Road Improvements			9,825
Max Total BUA (sf)			220,930
to issuance of BMP A			4 D)/
	TE ALLOWAB	LE BUA SUMM	
Total Site Area (sf)			
Max Lot BUA (sf)			
Max Road BUA (sf)			
Max Site BUA (sf)			
Max Site BUA (%)			29.99%
SITE / BI	 MP ALLOWAB	LE BUA SUMM	ARY
BMP #1	(sf)		533,610
BMP #2	(sf)		267,023
BMP #3	(sf)		434,293
BMP #4	(sf)		335,412
BMP #5	(sf)		125,453
BMP #6	(sf)		257,004
Total BMP Drainage	areas (sf)		1,952,795

BMP Max Allowable BUA exceeds Max Site BUA, therefore **OK** 

Total BMP Max Allowable BUA (sf)

**GENERAL NOTES:** 

**BOUNDARY INFORMATION** 

DISTANCE.

PUBLIC INFORMATION

TOPOGRAPHIC INFORMATION

BOUNDARY INFORMATION OBTAINED FROM SURVEY PREPARED BY ESP ASSOCIATES, P.A., ENTITLED "ALTA/NSPS LAND TITLE SURVEY OF TAX PARCELS:

TOPOGRAPHIC INFORMATION OBTAINED FROM SURVEY PREPARED FOR ESP ASSOCIATES, P.A., ENTITLED "TOPOGRAPHIC & TREE SURVEY OF TAX PARCELS : PART

FLOODPLAIN, STREAM AND WETLAND INFORMATION OBTAINED FROM SURVEY PREPARED BY ESP ASSOCIATES, P.A., ENTITLED "WETLANDS SURVEY OF

PRELIMINARY IN NATURE AND NEED TO BE VERIFIED FOR ADEQUATE SIGHT

2. ALL ROADWAY AND STREET SYSTEMS ARE CONSIDERED TO BE PRELIMINARY AND WILL NEED TO BE VERIFIED FOR SUFFICIENCY TO SATISFY OR EXCEED MINIMUM REQUIREMENTS ESTABLISHED IN THE TOWN OF HUNTERSVILLE ZONING AND SUBDIVISION ORDINANCES, AND APPLICABLE STANDARDS IDENTIFIED BY NCDOT. STREET CONNECTIONS ARE CONCEPTUAL AND MAY BE

PART #01741101, 01707227, & 01707228 DATED AUGUST 1, 2016.

TRACTS I-XIX TOTALING 233.783 ACRES" DATED MARCH 18, 2016.

1. PROPOSED PROJECT SITE ENTRANCE LOCATIONS ARE CONSIDERED

SUBJECT TO CHANGE BASED ON AGENCY INPUT AND REVIEW.

#01741101, 01707227, & 01707228 DATED AUGUST 5, 2016. FLOODPLAIN, STREAM, AND WETLAND INFORMATION

ACCESS POINTS/DRIVEWAYS/STREETS



P.O. Box 7030 NC - 704.583.4949


3475 Lakemont Blvd. Charlotte, NC 28241 Fort Mill, SC 29708 SC - 803.802.2440

www.espassociates.com

This drawing and/or the design shown are the property of ESP Associates, P.A. The reproduction, alteration, copying or other use of this drawing without their written consent is prohibited and any infringement will be subject to legal action. ESP Associates, P.A.

#### **Mattamy Homes**

2127 Ayrsley Town Blvd Suite 201 Charlotte NC 28273



### Magnolia Walk **Major Subdivision**

EPM #368972

### **Proposed BMP and Detention Drainage Areas**

HUNTERSVILLE, NC PROJECT LOCATION GRAPHIC SCALE  $1 \ INCH = 150 \ FT.$ 

PR	OJECT NO	DS1	9.100		
DR.	A WING	DS1	DS19-Conceptual Grading.dwg		
DA	TE	10/	)/20/2016		
DR.	AWN BY	DS			
СН	ECKED BY	DB			
AG	ENCY / S	UBMIT	TAL REVISION		
NO.	DATE	BY	REVISION		
Α	9-01-16	DS	PER REVIEW COMMENTS		
В	10-20-16	DS	PER REVIEW COMMENTS		
С	11-21-16	BS	PER REVIEW COMMENTS		

ESP ASSOCIATES IS NOT RESPONSIBLE FOR PLAN DEFICIENCIES CREATED BY INCORRECT, INCOMPLETE, MISSING OR OUTDATED INFORMATION DERIVED FROM PUBLIC SOURCES SUCH AS GIS, PLANNING AND ZONING DEPARTMENTS.

DA	1E	10/	(20/2016
DR.	AWN BY	DS	
СН	ECKED BY	DB	
AG	ENCY / S	UBMIT	TAL REVISION
NO.	DATE	BY	REVISION
A	9-01-16	DS	PER REVIEW COMMENTS
В	10-20-16	DS	PER REVIEW COMMENTS
С	11-21-16	BS	PER REVIEW COMMENTS
			<u> </u>





P.O. Box 7030 Charlotte, NC 28241 NC - 704.583.4949

3475 Lakemont Blvd. Fort Mill, SC 29708 SC - 803.802.2440


www.espassociates.com


This drawing and/or the design shown are the property of ESP Associates, P.A. The reproduction, alteration, copying or other use of this drawing without their written consent is prohibited and any infringement will be subject to legal action. ESP Associates, P.A.

#### **Mattamy Homes**

2127 Ayrsley Town Blvd Suite 201 Charlotte NC 28273

SEALS



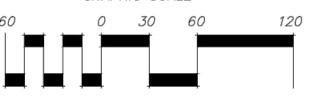


## Magnolia Walk Major Subdivision Sketch Plan

EPM #368972

# Fire Apparatus Exhibit (Sheet 1 of 3)

ROJECT LOCATION HUNTERSVILLE, NO



1 INCH = 60 FT.

PROJECT NO DS19.100
DRAWING DS19—Fire Apparatus Plan.dwg
DATE 11/21/2016
DRAWN BY GM
CHECKED BY MM
AGENCY / SUBMITTAL REVISION
NO. DATE BY REVISION
<del>-                                      </del>





P.O. Box 7030 Charlotte, NC 28241 NC - 704.583.4949


3475 Lakemont Blvd. Fort Mill, SC 29708 SC - 803.802.2440

www.espassociates.com

This drawing and/or the design shown are the property of ESP Associates, P.A. The reproduction, alteration, copying or other use of this drawing without their written consent is prohibited and any infringement will be subject to legal action. ESP Associates, P.A.

### **Mattamy Homes**

2127 Ayrsley Town Blvd Suite 201 Charlotte NC 28273





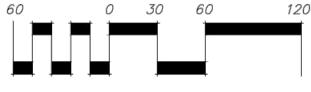
### Magnolia Walk Major Subdivision Sketch Plan

EPM #368972

Fire Apparatus
Exhibit
(Sheet 2 of 3)

PROJECT LOCATION HUNTERSVILLE, N

GRAPHIC SCALE



1 INCH = 60 FT.

PR	OJECT NO	DS1	9.100
DR	AWING	DS1	9—Fire Apparatus Plan.dwg
DA	TE	11/.	21/2016
DR	AWN BY	GM	
СН	ECKED BY	ММ	
AG	ENCY / S	UBMIT	TAL REVISION
NO.	DATE	BY	REVISION
-			





P.O. Box 7030 Charlotte, NC 28241 NC - 704.583.4949

3475 Lakemont Blvd. Fort Mill, SC 29708 SC - 803.802.2440

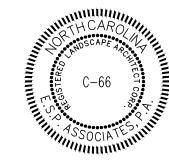
www.espassociates.com


This drawing and/or the design shown are the property of ESP Associates, P.A. The reproduction, alteration, copying or other use of this drawing without their written consent is prohibited and any infringement will be subject to legal action. ESP Associates, P.A.

#### **Mattamy Homes**

2127 Ayrsley Town Blvd Suite 201 Charlotte NC 28273

SEALS





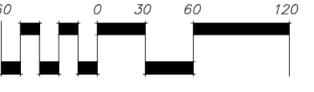
### Magnolia Walk Major Subdivision Sketch Plan

EPM #368972

## Fire Apparatus Exhibit (Sheet 3 of 3)

ROJECT LOCATION HUNTERSVILLE, NO

GRAPHIC SCALE



1 INCH = 60 FT.

PROJECT NO	DS19.100	
DRAWING	DS19—Fire Apparatus Plan.dwg	
DATE	11/21/2016	
DRAWN BY	GM	
CHECKED BY	MM	
AGENCY / S	UBMITTAL REVISION	
NO. DATE	BY REVISION	